# CALENDAR ITEM C05

A 1 02/22/13 PRC 8105.1 S 1 G. Asimakopoulos

## TERMINATION OF A RECREATIONAL PIER LEASE AND ISSUANCE OF A GENERAL LEASE – RECREATIONAL USE

#### LESSEE:

Kendall F. Rosemeyer, Trustee of the Kendall F. Rosemeyer Revocable Inter Vivos Trust dated November 11, 1998, as amended

#### APPLICANT:

Jaroth II, LLC, a Delaware Limited Liability Company

#### AREA, LAND TYPE, AND LOCATION:

Sovereign land in Lake Tahoe, adjacent to 6103 North Lake Boulevard, near Tahoe Vista, Placer County.

#### **AUTHORIZED USE:**

Continued use and maintenance of an existing pier, boat lift, and two mooring buoys.

#### LEASE TERM:

10 years, beginning January 4, 2012.

#### CONSIDERATION:

\$1,646 per year, with the State reserving the right to fix a different rent periodically during the lease term, as provided in the lease.

#### **SPECIFIC LEASE PROVISIONS:**

Insurance:

Liability insurance in the amount of no less than \$1,000,000.

#### Other:

The proposed lease contains a provision requiring the Applicant to obtain authorization from the Tahoe Regional Planning Agency (TRPA) for the mooring buoys within two years after the adoption of a Final Environmental Impact Statement (FEIS) for the Lake Tahoe Shorezone Ordinance Amendments and approval of the amended ordinances. This is a continuation of the process the Commission used from approximately

### CALENDAR ITEM NO. C05 (CONT'D)

1995 to October 2008 when TRPA adopted an FEIS and Ordinance Amendments supported by the FEIS. In September 2010, the U.S. District Court invalidated the FEIS and nullified the Amendments. When additional information is available, Commission staff will advise the Commission on any suggested modifications to the process used by the Commission pending resolution of the TRPA FEIS and amended ordinance issues.

#### OTHER PERTINENT INFORMATION:

- 1. Applicant owns the upland adjoining the lease premises.
- 2. On August 22, 2008, the Commission approved a 10-year Recreational Pier Lease with Kendall F. Rosemeyer, Trustee of the Kendall F. Rosemeyer Revocable Inter Vivos Trust dated November 11, 1998, as amended. That lease will expire on August 31, 2018. On January 4, 2012, the upland was deeded to Jaroth II, LLC, a Delaware Limited Liability Company. The Applicant is now applying for a new General Lease Recreational Use. Staff recommends that the existing lease be terminated because the prior lessee cannot be found.
- 3. **Lease Termination:** The staff recommends that the Commission find that the subject lease termination does not have a potential for resulting in either a direct or a reasonably foreseeable indirect physical change in the environment, and is, therefore, not a project in accordance with the California Environmental Quality Act (CEQA).

Authority: Public Resources Code section 21065 and California Code of Regulations, Title 14, sections 15060, subdivision (c)(3), and 15378.

4. **Issuance of Lease:** The staff recommends that the Commission find that this activity is exempt from the requirements of CEQA as a categorically exempt project. The project is exempt under Class 1, Existing Facilities; California Code of Regulations, Title 2, section 2905, subdivision (a)(2).

Authority: Public Resources Code section 21084 and California Code of Regulations, Title 14, section 15300 and California Code of Regulations, Title 2, section 2905.

5. This activity involves lands identified as possessing significant environmental values pursuant to Public Resources Code section 6370 et seq., but such activity will not affect those significant lands. Based upon

### CALENDAR ITEM NO. C05 (CONT'D)

the staff's consultation with the persons nominating such lands and through the CEQA review process, it is the staff's opinion that the project, as proposed, is consistent with its use classification.

#### **EXHIBITS:**

- A. Land Description
- B. Site and Location Map

#### RECOMMENDED ACTION:

It is recommended that the Commission:

#### **CEQA FINDING:**

**Lease Termination:** Find that the subject lease termination is not subject to the requirements of CEQA pursuant to California Code of Regulations, Title 14, section 15060, subdivision (c) (3), because the subject activity is not a project as defined by Public Resources Code section 21065 and California Code of Regulations, Title 14, section 15378.

**Issuance of Lease:** Find that the activity is exempt from the requirements of CEQA pursuant to California Code of Regulations, Title 14, section 15061 as a categorically exempt project, Class 1, Existing Facilities; California Code of Regulations, Title 2, section 2905, subdivision (a)(2).

#### SIGNIFICANT LANDS INVENTORY FINDING:

Find that this activity is consistent with the use classification designated by the Commission for the land pursuant to Public Resources Code section 6370 et seq.

#### **AUTHORIZATION:**

- Authorize termination, effective January 3, 2012, of Lease No. PRC 8105.9, a Recreational Pier Lease, issued to Kendall F. Rosemeyer, Trustee of the Kendall F. Rosemeyer Revocable Inter Vivos Trust dated November 11, 1998, as amended.
- 2. Authorize issuance of a General Lease Recreational Use to Jaroth II, LLC, a Delaware Limited Liability Company, beginning January 4, 2012, for a term of 10 years, for the continued use and maintenance of an existing pier, boat lift, and two mooring buoys as described in Exhibit A and shown on Exhibit B (for reference purposes only) attached and by this reference made a part hereof;

### CALENDAR ITEM NO. C05 (CONT'D)

annual rent in the amount of \$1,646 with the State reserving the right to fix a different rent periodically during the lease term, as provided in the lease; and liability insurance with coverage of no less than \$1,000,000.

#### EXHIBIT A

#### PRC 8105.1

#### LAND DESCRIPTION

Three parcels of submerged lands situated in the bed of Lake Tahoe, lying adjacent to Lot 4 of fractional Section 14, Township 16 North, Range 17 East, M.D.B.&M., as shown on Official Government Township Plat approved November 10, 1865, County of Placer, State of California, more particularly described as follows:

PARCEL 1 - PIER

All those lands underlying an existing pier and boat lift lying adjacent to that parcel described in Grant Deed recorded January 4, 2012 as Document Number 2012-0000319-00 in Official Records of said County.

TOGETHER WITH a ten foot impact area.

EXCEPTING THEREFROM any portion lying landward of elevation 6223 feet LTD on the shoreline of said Lake Tahoe.

PARCEL 2 & 3 – BUOYS

Two circular parcels of land, each being 50 feet in diameter, underlying two existing buoys lying adjacent to those parcels described in Grant Deed recorded January 4, 2012 as Document Number 2012-0000319-00 in Official Records of said County.

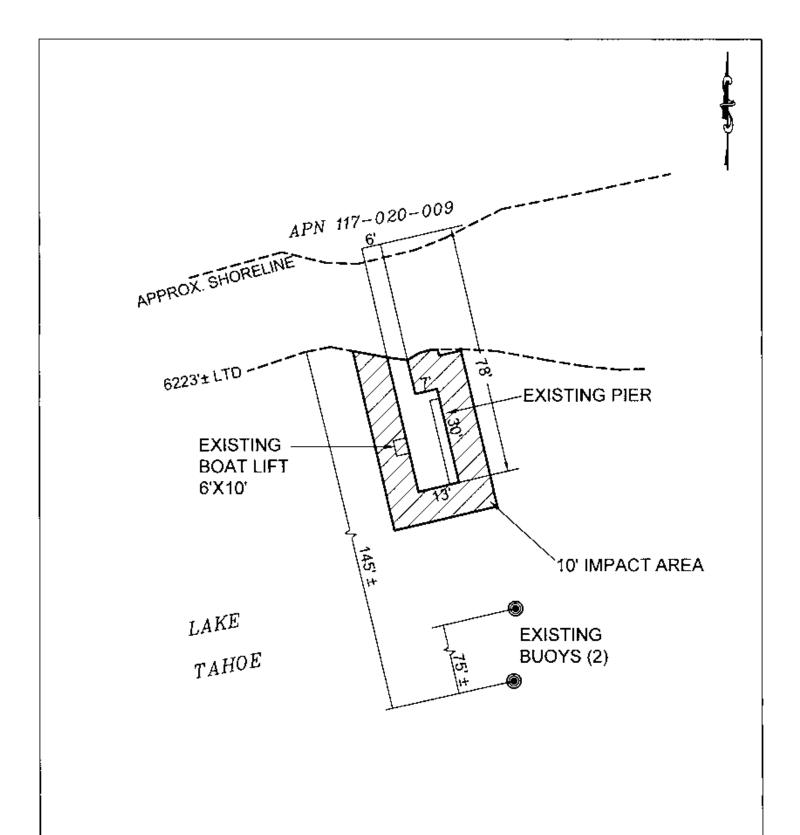
Accompanying plat is hereby made part of this description.

#### END OF DESCRIPTION

Prepared 11/27/2012 by the California State Lands Commission Boundary Unit.



Page 1 of 2



### **EXHIBIT A**

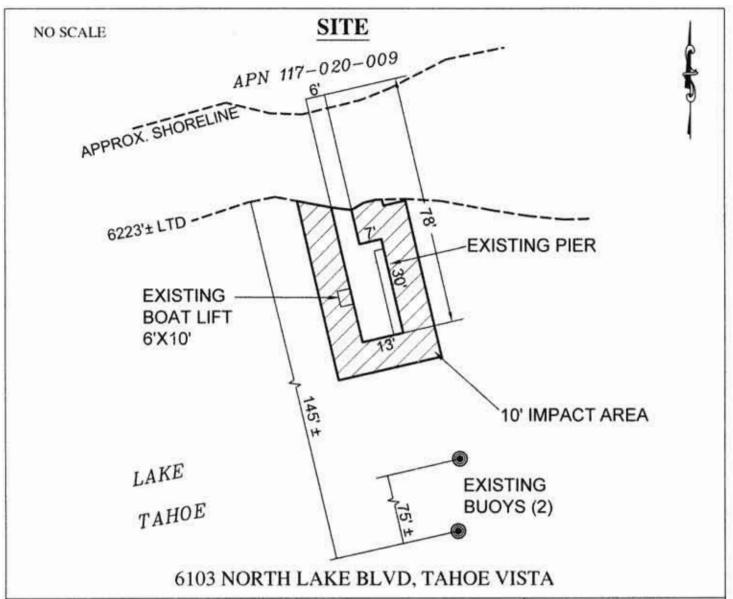
Page 2 of 2

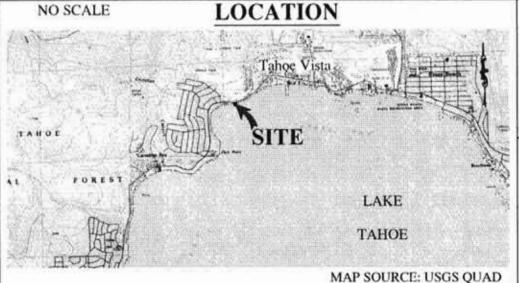
TS 11/27/12

LAND DESCRIPTION PLAT PRC 8105.1, JAROTH II, LLC PLACER COUNTY

CALIFORNIA STATE LANDS COMMISSION







This Exhibit is solely for purposes of generally defining the lease premises, is based on unverified information provided by the Lessee or other parties and is not intended to be, nor shall it be construed as, a waiver or limitation of any State interest in the subject or any other property.

### Exhibit B

PRC 8105.1 JAROTH II, LLC APN 117-020-009 GENERAL LEASE -RECREATIONAL USE PLACER COUNTY

