MINUTE ITEM

This Calendar Item No. <u>C23</u> was approved as Minute Item No. <u>23</u> by the California State Lands Commission by a vote of <u>3</u> to <u>6</u> at its <u>6 14-99</u> meeting.

CALENDAR ITEM
C23

. – **13**

06/14/99PRC 6397.9 **WP 6397.9 M. Howe**

DREDGING LEASE

LESSEE:

3

S

City and County of San Francisco Recreation and Park Department 501 Stanyan Street San Francisco, California 954117

AREA, LAND TYPE, AND LOCATION:

Granted lands with minerals reserved within the West Basin of the San Francisco Marina Small Craft Harbor, San Francisco Bay, City and County of San Francisco.

AUTHORIZED USE:

Maintenance dredge a maximum of 178,200 cubic yards of material to maintain a navigable depth within the marina. Dredged materials will be disposed of at the United States Army Corps of Engineers' approved Alcatraz Disposal Site (SF-11). Sand will be tested for grain size and possible upland uses.

LEASE TERM:


Five years, beginning July 1, 1999.

CONSIDERATION:

No royalty will be charged for disposal of dredged material; a minimum of \$0.65 per cubic yard will be charged for any material used for private benefit or commercial sale purposes.

OTHER PERTINENT INFORMATION:

- 1. The dredging activity is part of a larger sand mining project, approximately 175,000-600,000 cubic yards of material over a five-year period, located on the outer jetty and entrance to the San Francisco Marina. This area is located on granted sovereign lands, with no minerals reserved to the State; therefore this portion of the project is not within the jurisdiction of the California State Lands Commission.
- A Negative Declaration was prepared and adopted for this project by the City and County of San Francisco. The California State Lands Commission's staff has reviewed such document.



CALENDAR ITEM NO. C23 (CONT'D)

3. This activity involves lands identified as possessing significant environmental values pursuant to Public Resources Code sections 6370, et seq. Based upon the staff's consultation with the persons nominating such lands and through the CEQA review process, it is the staff's opinion that the project, as proposed, is consistent with its use classification.

FURTHER APPROVALS REQUIRED:

San Francisco Bay Regional Water Quality Control Board; United States Army Corps of Engineers; San Francisco Bay Conservation and Development Commission.

EXHIBIT:

A. Location and Site Map

RECOMMENDED ACTION:

IT IS RECOMMENDED THAT THE COMMISSION:

CEQA FINDING:

FIND THAT A NEGATIVE DECLARATION WAS PREPARED AND ADOPTED FOR THIS PROJECT BY THE CITY AND COUNTY OF SAN FRANCISCO AND THE COMMISSION HAS REVIEWED AND CONSIDERED THE INFORMATION CONTAINED THEREIN.

SIGNIFICANT LANDS INVENTORY FINDING:

FIND THAT THIS ACTIVITY IS CONSISTENT WITH THE USE CLASSIFICATION DESIGNATED FOR THE LAND PURSUANT TO PUBLIC RESOURCES CODE SECTIONS 6370, ET SEQ.

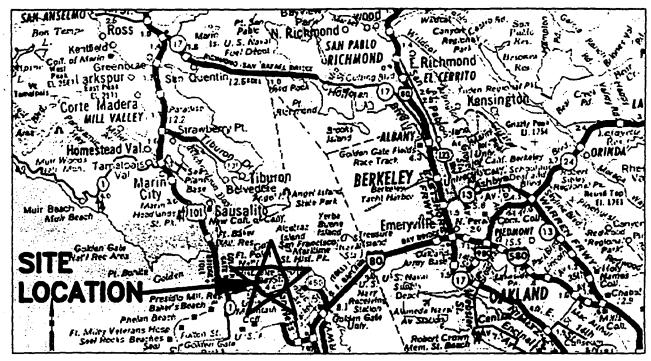
AUTHORIZATION:

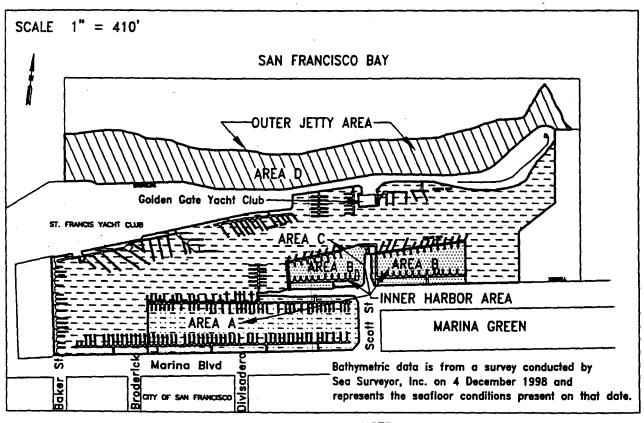
AUTHORIZE ISSUANCE TO THE CITY AND COUNTY OF SAN FRANCISCO RECREATION AND PARK DEPARTMENT OF A FIVE- YEAR DREDGING LEASE, BEGINNING JULY 1, 1999; FOR DREDGING A MAXIMUM OF 178,200 CUBIC YARDS OF MATERIAL FROM THE WEST BASIN OF THE SAN FRANCISCO MARINA, SAN FRANCISCO BAY, TO MAINTAIN A NAVIGABLE DEPTH. DREDGED MATERIALS WILL BE DISPOSED OF AT THE UNITED STATES ARMY CORPS OF ENGINEERS' APPROVED ALCATRAZ DISPOSAL SITE (SF-11) OR AT AN UPLAND DISPOSAL SITE FOR PUBLIC USE AND BENEFIT. SUCH PERMITTED ACTIVITY IS CONTINGENT UPON APPLICANT'S COMPLIANCE WITH APPLICABLE PERMITS, RECOMMENDATIONS, OR LIMITATIONS ISSUED BY FEDERAL, STATE AND LOCAL GOVERNMENTS. NO ROYALTY SHALL BE

CALENDAR ITEM NO. C 23(CONT'D)

CHARGED FOR DISPOSAL OF DREDGED MATERIAL; \$0.65 PER CUBIC YARD SHALL BE CHARGED FOR ANY MATERIAL USED FOR PRIVATE BENEFIT OR COMMERCIAL SALE PURPOSES.

CALENDAR PAGE CO5591





VICINITY MAP AND SITE PLAN VIEW

NOTE: SF-11 Disposal Site For Inner Harbor Area Requested Permit Volume = 178,200 cu. yds. Upland Reuse Disposal Site For Outer Jetty Area Requested Permit Volume = 267,000 cu. yds.

PURPOSE: Maintenance dredging of accumulated sediments IN San Francisco Bay AT San Francisco Marina DATUM: MLLW EXHIBIT A STATE California COUNTY OF San Franscisco APPLICATION BY: ADJACENT PROPERTY OWNERS CALENDAR PACEO C113 City of San Francisco **GGNRA** Department of Parks and Re 2 Presidio Trust SHEET