MINUTE ITEM
This Calendar Item No. 85
was approved as Minute Item
No. 85 by the State Lands
Charlission by a vote of 3
to 0 at its June 14,1990
meeting.

CALENDAR ITEM

85

A 4

S 2

06/11/90 W 2400.178 Fossum Kouyoumdjian

CONSIDERATION OF BOUNDARIES AND PROPOSAL TO ANNEX TIDE AND SUBMERGED LANDS INTO THE CITY OF RIO VISTA, SOLANO COUNTY

APPLICANT:

City of Rio Vista One Main Street P. O. Box 745

Rio Vista, California 94571

The State Lands Commission has received a request from the City of Rio Vista to review and approve the boundaries for the Rio Vista Annexation No. 23.

The area proposed for annexation includes approximately 420 acres of land, more or less, and includes approximately 160 acres of tide and submerged lands in the Sacramento River. The portion of the annexation involving state lands is included within the parcels described in Exhibit "A" as Parcels "B" and "C". The general location of the subject area lies adjacent to the existing city limits of Rio Vista. The EIR for the annexation states that no development is proposed for the Sacramento River area.

Pursuant to Government Code Section 56108(a), the Commission must consent before land under its jurisdiction can be annexed. Government Code Sections 56108(c) and (d), further state that the Commission is to review and approve or deny the proposed annexation boundaries as appropriate and correct.

(ADDED 06/08/90)

-1-

CALENDAR PAGE	5	2	U.	
CONCENDANT PAGE AND	1	7	クト	
MINUTE PAGE			20	-

# CALENDAR ITEM NO. 85 (CONT'D)

The staff of the Commission has also reviewed the proposed annexation boundary description and finds it adequate pursuant to Section 56108(c) and (d). The staff has no objection to transfer of local political jurisdiction from the County of Solano to the City of Rio Vista pursuant to Section 56108(a).

# STATUTORY AND OTHER REFERENCES:

- A. P.R.C.: Div. 6, Parts 1 and 2; Div. 13.
- B. Cal. Code Regs.: Title 2, Div. 3; Title 14, Div. 6.

AB 884:

N/A.

### OTHER PERTINENT INFORMATION:

 The City of Rio Vista, acting as Lead Agency for the purposes of CEQA, certified an EIR for the Rio Vista Annexation (SCH 89091912) on April 19, 1990.

**EXHIBITS:** 

- A. Land Description.
- B. Location Map.
- C. Site Map.

## IT IS RECOMMENDED THAT THE COMMISSION:

- FIND THAT THE ACTIVITY IS EXEMPT FROM THE REQUIREMENTS OF THE CEQA PURSUANT TO 14 CAL. CODE REGS. 15061 BECAUSE THE ACTIVITY IS NOT A PROJECT AS DEFINED BY P.R.C. 21065 AND 14 CAL. CODE REGS. 15378.
- 2. CONSENT TO THE PROPOSED ANNEXATION, PURSUANT TO GOVERNMENT CODE SECTION 56108(a), AS THE LANDOWNER HAVING EXCLUSIVE JURISDICTION (P.R.C. SECTION 6301) OF ANY AND ALL SOVEREIGN FIDE AND SUBMERGED LANDS LYING IN THE BEDS OF TIDAL AND NAVIGABLE WATERWAYS WITHIN THE AREA DESCRIBED IN EXHIBIT "A", WHICH CONSENT SHALL BE VALID FOR A PERIOD OF TWO YEARS, DURING WHICH THAT PROPOSED ANNEXATION MUST BE FINALIZED.
- APPROVE THE PROPOSED BOUNDARIES FOR THE RIVER VISTA ANNEXATION NO. 23, CITY OF RIO VISTA, SOLANO COUNTY, PURSUANT TO CALIFORNIA GOVERNMENT CODE SECTION 56108(c) AND (d) AS DESCRIBED IN EXHIBIT "A" ATTACHED AND BY REFERENCE MADE A PART HEREOF, SUCH APPROVAL SHALL BE OPERATIVE FOR A PERIOD OF TWO YEARS DURING WHICH TIME THE PROPOSED ANNEXATION MUST BE FINALIZED.

(ADDED 06/08/90)

CALENDAR PAGE 5 9 0. 5
MINUTE PAGE 1726

# CALENDAR ITEM NO. 8 5 (CONT'D)

4. AUTHORIZE STAFF COUNSEL TO GIVE THE REQUISITE NOTICE OF SAID APPROVAL TO THE CITY OF RIO VISTA AND TO THE EXECUTIVE OFFICER OF SOLANO COUNTY LAFCO, PURSUANT TO CALIFORNIA GOVERNMENT CODE SECTION 56108(e).

(ADDED 06/08/90)

-3-

CALENDAR PAGE 5 Q 0. 2
MINUTE PAGE 1727

#### EXHIBIT "A"

#### LAND DESCRIPTION

W 2400.178

Description of Annexation 23 E to the City of Rio Vista, County of Solano, State of California


#### Parcel A:

Commencing at the most northerly corner of Annexation No. 14 to the City of Rio Vista; thence South 44° 54' 00" East along the northeasterly line of said Annexation 60.00 feet to the TRUE POINT OF BEGINNING; thence continuing South 44° 54' 00" East 1309.00 feet; thence South 45° 19' 00" West along the southeasterly line of said Annexation No. 14, a distance of 1340 feet; thence South 44° 55' 00" East along the northeasterly line of said Annexation No. 14, a distance of 1449.70 feet to the northerly line of Annexation No. 7 to the City of Rio Vista; thence North 44° 54' 41" East along the northeasterly line of said Annexation No.7 a distance of 2637.82 feet to the north side of County Road No. 203 (60 feet wide) also known as Airport Road; thence South 45° 27' 00" East along the north side of Airport Road, 100 feet more or less to the easterly line of Lot 33 of the Rancho Los Uplinos recorded in Book 1 of Maps at page 121; thence North 44° 54' 41" East along said easterly line of Lot 33, a distance of 1320.00 feet; thence North 45° 27' 00" West parallel with Airport Road, 2850 feet more or less to the vesterly line of Lot 30 of said Rancho Los Ulpinos; thence South 44° 54' 41" West along said westerly line of Lot 30. a distance of 1320.00 feet to the northerly line of Airport Road and the most easterly corner of Annexation No. 16 to the City of Rio Vista; thence South 45° 18' 00" West along the easterly line of County Road 506, (60 feet wide) also known as Church Road, and the easterly line of Annexation No. 16, a distance of 1309.2 feet to the TRUE POINT OF BEGINNING.

#### Parcel B:

Commencing at U.S.G.S. Pier No. 6; thence South 50° 25' 00" East 759.0 feet; thence South 45' 15' 00" East 185.46 feet to a point on the high water line of the west bank of the Sacrapento River, said point being the TRUE POINT OF BEGINNING; thence in a generally northerly direction along said high water line and said west bank, 266 feet more or less to a point being South 45' 08' 00" East 1680.03 feet from an iron pipe, set in concrete, with a survey tag marked L.S. 1818, marking the Southeast corner of Perry's Addition recorded in Book 2 of Record Maps at page 34; thence continuing in a generally northeasterly direction along the said west bank and said high water line, 5,300 feet more or less to a point in the northeasterly line of Annexation No. 6 to the City of Rio Vista; thence North 45° 33' 08" West 80 feet more or less to the westerly side of Old County Road No. 474 (approximately 80 feet wide) also known as State Highway 84 and the most southerly corner of Annexation No. 11 to the City of Rio Vista; thence the following courses and distance along the easterly and northerly side of said Annexation No. 11:

North	44.	02'	00"	East	447.29	feet
North	27.	24	00"	East	54.33	feet
North	20.	59 1	00m	East	100.00	feet



```
feet
North 24' 55' 00" East
                                100.00
North 35' 15' 30" East
                                          feet
                                100.00
North 39' 20' 00" East
                                300.00
                                          feet
North 34' 00' 30" East
                                          feet
                                100.00
North 25' 52' 00" East
                                          feet
                                100.00
North 19' 07' 30" East
                                132.60
                                          foot.
North 21' 23' 30" East
                                142,45
                                          faet
North 54' 34' 00" West
                                          feet and
                                183.88
                                          feet to
North 54' 44' 24" West
                                651.88
```

the most southerly corner of Annexation No. 18 to the City of Rio Vista; thence along the easterly side of said Annexation No. 18 the following courses and distances:

North	35'	471	4911	East	900.00	feet	
North						feet	
North	35.	53'	17"	East	423.43	feet	to

a point in the southerly line of County Road No. 203 (100 feet wide) also known as Airport Road and the southerly line of Annexation No. 10 to the City of Rio Vista; thence South 54° 12' 00" East along the southerly line of said Annexation No. 10, a distance of 547.52 feet; thence North 37' 35' 19" East a distance of 241.98 feet to the most westerly corner of Annexation No. 19 to the City of Rio Vista; thence South 52' 08' 00" East along the south line of said Annexation No. 19, a distance of 214.41 feet; thence North 36' 16' 30" East along the easterly line of said Annexation No. 19, a distance 68.06 feet; thence North 52° 08' 00" West along the northerly line of said Annexation No. 19, a distance of 212.54 feet to a point in the easterly line of said Annexation No. 10; thence North 37' 35' 19" East along the easterly line of said Annexation No. 10, a distance of 210.00 feet to the most westerly corner of Annexation No. 13 to the City of Rio Vista; thence South 52. 08' 00" East along the southerly line of said Annexation No. 13, a distance of 209.91 feet; thence North 37° 53' 00" East along the easterly line of said Annexation No. 13, a distance of 210.00 fest to an angle point in the boundary of said Annexation No. 10; thence along the easterly line of said Annexation No. 10, North 37° 53' 00" East 10.80 feet, North 40° 00' 00" East 137.34 feet and North 39° 58' 06" East 480.60 feet; thence North 53° 44' 53" West along the northerly line of said Annexation No. 10 a distance of 32.00 feet to an angle point in the boundary of Annexation No. 12 to the City of Rio Vista; thence along the easterly line of said Annexation No. 12, the following courses and distances:

North	46	58'	22"	East	373.07	feet	
North					132.15	feet	
North					174.90		
South					104.28		
South					136.92		
North	56.	15'	30"	East	201.16	feet	to

The beginning of a tangent curve concave northwesterly and having a radius of 472.00 feet; thence northeasterly along said curve and along said Annexation No. 12 through a central angle of 14° 13′ 33" a distance of 117.24 feet; thence North 42° 01′ 37" East tangent to said curve and along said easterly line of said Annexation No. 12, a distance of 438.20 feet (shown as 444 ± feet on Annexation No. 12); thence North 51° 32′ 06" West along the northerly line of said Annexation No. 12 a distance of 415.28 feet; thence along the westerly line of said Annexation No. 12 and Annexation No. 10, the following courses and distances:

South 64° 45' 06" West 1013.60 feet 130.07 feet 130.07 feet 130.07 feet 130.07 feet 130.07 feet 130.07 feet 170 West 1187.73 feet 187.73 feet and 187.73 feet 187.74 feet to

an angle point in Annexation No. 6 to the City of Rio Vista; thence North 44° 36' 00" West 101.45 feet; thence 100 feet westerly and parallel with the westerly line of said Annexation No. 10 and said Annexation No. 12, the following courses and distances:

North 55' 05' 43" East 394.65 feet
North 52' 36' 16" East 1196.21 feet
North 64' 46' 17" East 31.89 feet
North 62' 36' 00" East 130.05 feet and
North 64' 45' 06" East 1015.48 feet; thence

North 60° 00' 00" East 98.36 feet to the coutherly line of the lands of Lois T. Herringer et. al.; thence continuing North 60° 00' 00" East 1300.00 feet more or less to the westerly line of State Highway No. 84 (80 feet wide); thence South 30° 00' No" East 190.00 feet more or less to a point on the high water line of the west bank of the Sacramento River, and located northeasterly a distance of 7000 feet, more or less, from a point in the northeasterly line of Annexation No. 6 to the City of Rio Vista; Thence South 45° 15' 00" East 1200.00 feet more or less to the Sacramento-Solano County line; thence southwesterly along said County line 12,800 feet more or less to a point on said county line located South 45° 15' 00" East 1000.00 feet more or less from the TRUE POINT OF BEGINNING; thence North 45° 15' 00" West 1000.00 feet more or less to the TRUE POINT OF BEGINNING

Excepting therefrom, that portion of State Route 84 (of varying width) lying adjacent to and easterly of said Annexation Numbers 10,12 and 13.

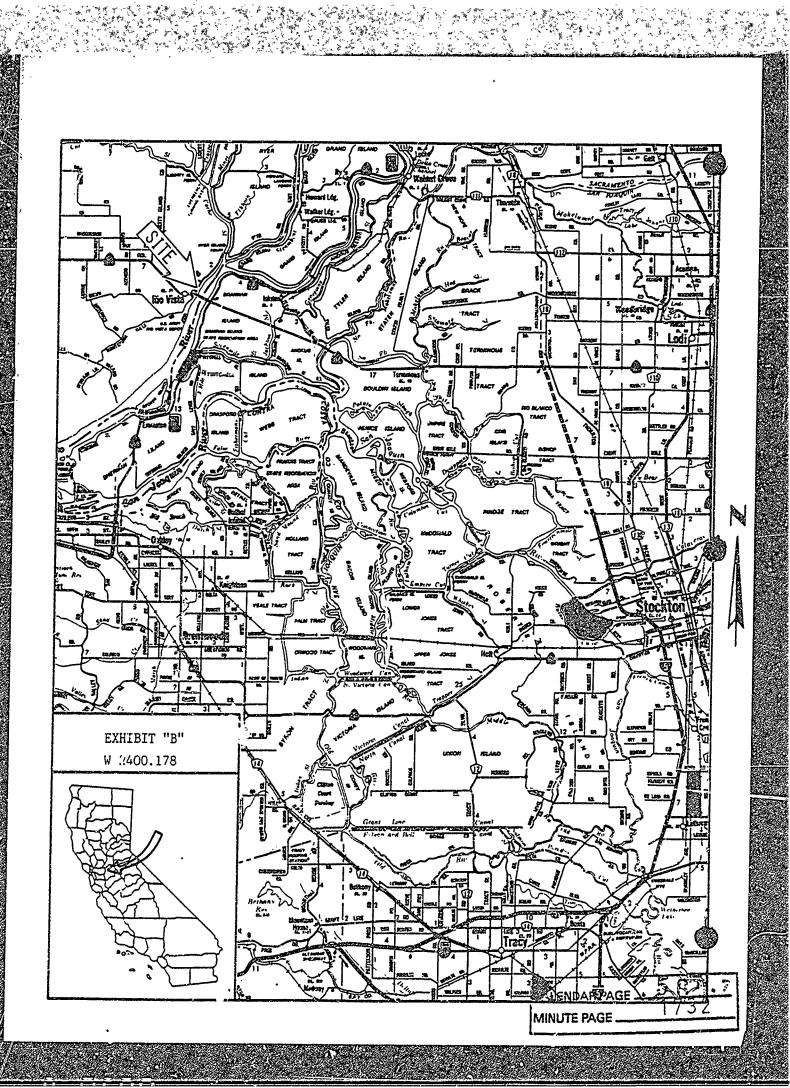
#### Parcel C:

Commencing at U.S.G.S. Pier No. 6; thence South 50° 25' 00" East 759.0 feet; thence South 45° 15' East 185.46 feet to a point on the high water line of the west bank of the Sacramento River, said point being the TRUE POINT OF BEGINNING; thence in a generally northeasterly direction along said high water line and said west

CALENDAR PAGE 580.5 MINUTE PAGE 1730 bank, 266 feet more or less to a point being South 45° 08' 00" East 1680.03 feet from an iron pipe, set in concrete, with a survey tag marked L.S. 1818, marking the Southeast corner of Perry's Addition 00" West 1347.96 feet; thence South 16° 28' 00" West 232.00 feet; thence South 36° 25' 07" East 46.44 feet; thence South 49° 26' 48" East 152.76 feet; thence South 35° 05' 27" East 147.08 feet; thence South 44° 47' 00" East 930.24 feet to a point located South 50° 25' East 185.46 feet to the TRUE POINT OF BEGINNING.

END OF DESCRIPTION
REVIEWED JUNE 8, 1990 BY LLB.

CALENDAR PAGE 5 2 0 6 MINUTE PAGE 1731

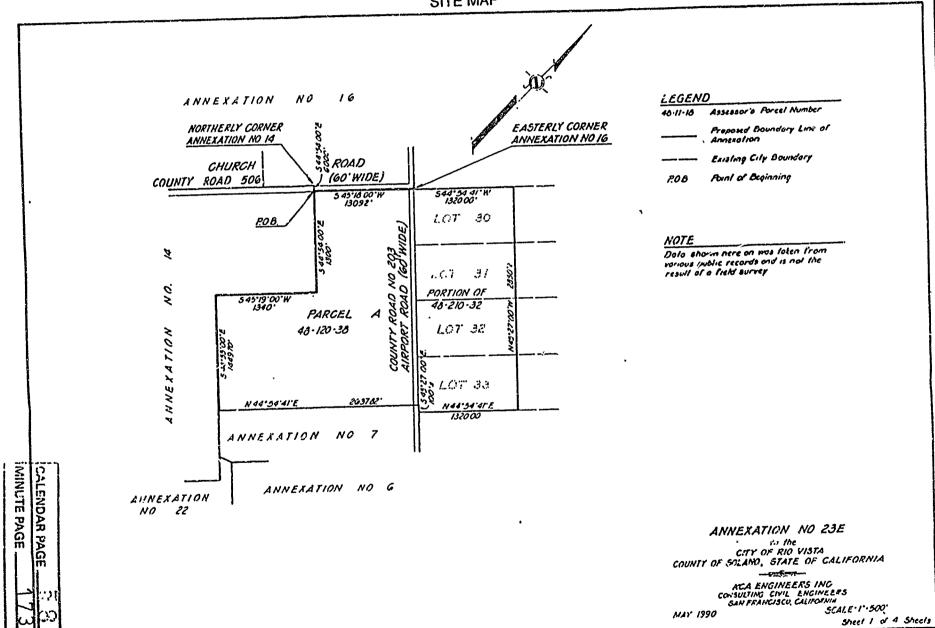






SITE MAP

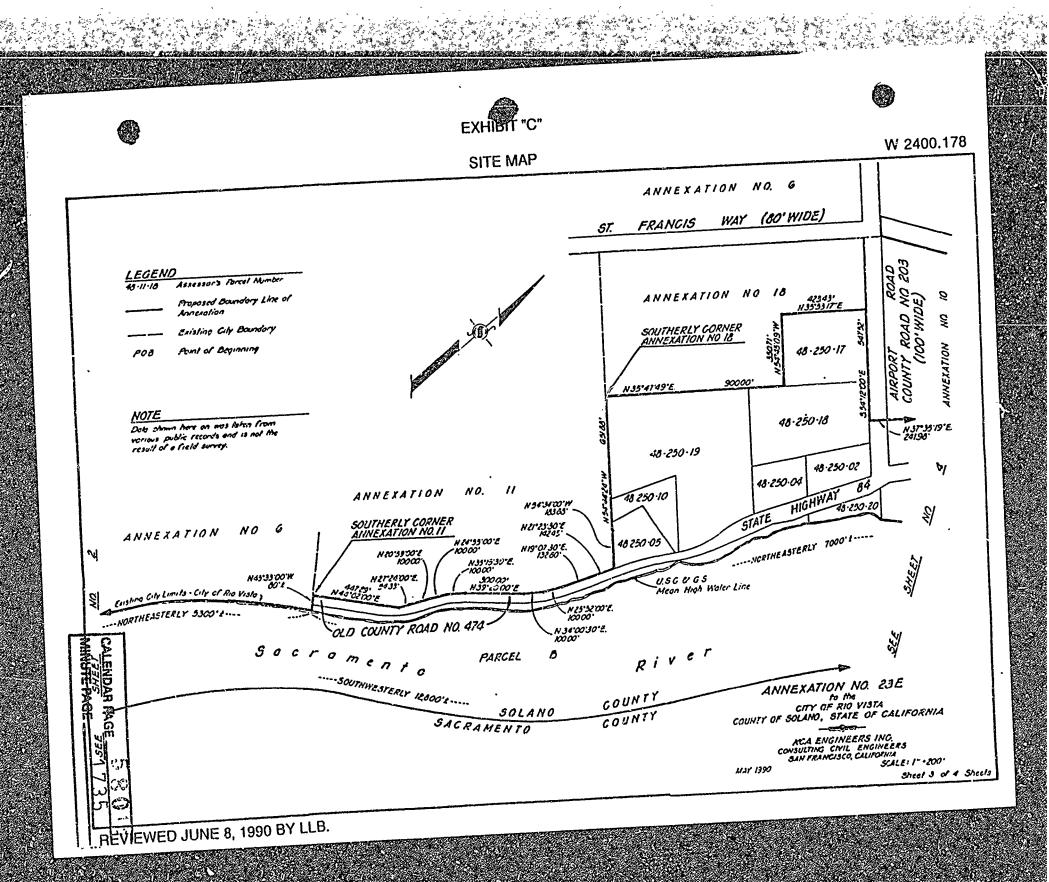
W 2400.178



FILVIEWED JUNE 8, 1990 BY LLB.

EXHIBIT "C" W 2400.178 SITE MAP SE CORNER PERRY'S ADDITION SECOND STREET 5430800 Z. IRON PIPE - LS 1818 (GO WIDE) N.3025'07'W 46 44' Custing City Limits -City of Rio 119to 49-190-05 Existing City Limits = "City of 210 Visto N4922540W 132W N3509777W USG5 Existing City Limits -City of Rio Visto USC & GS Heon High Woler Line \_SOUTHWESTERLY 12,000's ---7751 N 300251007N 75900 USCUGS Mean High Hicker Line 49. 200.05 N4575700 W 10540 NORTHEASTERLY PARCEL B & C MINUTE PAGE CALENGAR LEGEND Assessor's Parcel Number

ANNEXATION NO. 23E Proposed Boundary Line of COUNTY OF SOLANO, STATE OF CALIFORNIA PAGE Ennerotion Existing City Boundary Dolo shown here on was laten from voricus public records and is not the result of a field survey. Point of Beginning ACA ENGINEERS INC.
CONSULTING CIVIL ENGINEERS
GAN FRANCISCO, CALIFORNIA ROB. SCALE: 1 . 200' KAY 1990 gel 2 of 4 Sheels WED JUNE 8, 1990 BY LLB.



## **EXHIBIT "C"**

