STAFF REPORT C13

| Α | 1 | 12/03/18 |
|---|---|------------|
| | | PRC 4247.1 |
| S | 1 | S. Avila |

GENERAL LEASE - RECREATIONAL USE

APPLICANT:

Bruce Clarke Kennedy as Trustee of the Bruce Clarke Kennedy Living Trust, U/T/A April 12, 2017

PROPOSED LEASE:

AREA, LAND TYPE, AND LOCATION:

Sovereign land in Lake Tahoe, adjacent to 4470 North Lake Boulevard, near Carnelian Bay, Placer County.

AUTHORIZED USE:

Continued use and maintenance of an existing pier and boat hoist.

LEASE TERM:

10 years beginning December 1, 2018.

CONSIDERATION:

\$274 per year, with an annual Consumer Price Index adjustment.

SPECIFIC LEASE PROVISIONS:

- Liability insurance in an amount no less than \$1,000,000 per occurrence.
- Lessee shall not store any personal items or construct any improvements in the Public Trust easement that may impair the public uses of access, navigation, fishing, and lake-related recreational uses.

STAFF ANALYSIS AND RECOMMENDATION:

Authority:

Public Resources Code sections 6005, 6216, 6301, 6501.1, 6503, and 6503.5; California Code of Regulations, title 2, sections 2000 and 2003.

Public Trust and State's Best Interests Analysis:

On January 29, 2009, the Commission authorized the issuance of a Recreational Pier Lease for an existing pier and boat hoist to Charles C.

STAFF REPORT NO. C13 (CONT'D)

Kennedy and Bruce C. Kennedy (<u>Item C05, January 29, 2009</u>). The expiration date of the lease is November 30, 2018. On September 11, 2017, ownership of the upland parcel transferred to Bruce Clarke Kennedy as Trustee of the Bruce Clarke Kennedy Living Trust, U/T/A April 12, 2017. The Applicant is applying for a General Lease – Recreational Use for the continued use and maintenance of the existing pier and boat hoist.

The Applicant owns the uplands adjoining the lease premises. The subject facilities are privately owned and maintained. The pier and boat hoist are used for the mooring and docking of boats. Recreational boating is a water-dependent use that is generally consistent with the common law Public Trust Doctrine. The California Legislature has identified private recreational boating facilities as an authorized use of Public Trust land (Pub. Resources Code, § 6503.5).

The pier and boat hoist have been in Lake Tahoe for many years at this location. The pier is built on single pilings. The immediate area of the pier is surrounded by large and small boulders. The topography and location of upland structures provide access for the pier and allow the public to navigate next to and, at low water levels, pass under the pier within the Public Trust easement.

The proposed lease does not alienate the State's fee simple interest or permanently impair public rights. The lease is limited to a 10-year term and does not grant the Lessee exclusive rights to the lease premises and reserves an easement to the public for Public Trust-consistent uses. Upon termination of the lease, the lessee may be required to remove all improvements and restore the lease premises to their original condition.

The proposed lease requires the lessee to insure the lease premises and indemnify the State for any liability incurred as a result of the lessee's activities thereon. The lease also requires the payment of annual rent to compensate the people of the State for the occupation of the public land involved.

For all the reasons above, staff believes the issuance of this lease will not substantially interfere with Public Trust needs at this location, at this time, and for the foreseeable term of the proposed lease; and is in the best interests of the State.

OTHER PERTINENT INFORMATION:

1. This action is consistent with Strategy 1.1 of the Commission's Strategic Plan to deliver the highest levels of public health and safety in the

STAFF REPORT NO. C13 (CONT'D)

protection, preservation, and responsible economic use of the lands and resources under the Commission's jurisdiction, and Strategy 1.3 to promote, expand, and enhance appropriate public use and access to land along the State's inland and coastal waterways.

- 2. On October 24, 2018, the Tahoe Regional Planning Agency's Governing Board certified a new Final Environmental Impact Report and adopted Lake Tahoe Shorezone Ordinance Amendments. These Amendments are anticipated to take effect on December 23, 2018.
- 3. Staff recommends that the Commission find that this activity is exempt from the requirements of the California Environmental Quality Act (CEQA) as a categorically exempt project. The project is exempt under Class 1, Existing Facilities; California Code of Regulations, title 2, section 2905, subdivision (a)(2).

Authority: Public Resources Code section 21084 and California Code of Regulations, title 14, section 15300 and California Code of Regulations, title 2, section 2905.

EXHIBITS:

- A. Land Description
- B. Site and Location Map

RECOMMENDED ACTION:

It is recommended that the Commission:

CEQA FINDING:

Find that the activity is exempt from the requirements of CEQA pursuant to California Code of Regulations, title 14, section 15061 as a categorically exempt project, Class 1, Existing Facilities; California Code of Regulations, title 2, section 2905, subdivision (a)(2).

PUBLIC TRUST AND STATE'S BEST INTERESTS:

Find that the proposed lease will not substantially impair the public rights to navigation and fishing or substantially interfere with Public Trust needs and values at this location, at this time, and for the foreseeable term of the lease; is consistent with the Public Trust Doctrine; and is in the best interests of the State.

AUTHORIZATION:

Authorize issuance of a General Lease – Recreational Use to the Applicant beginning December 1, 2018, for a term of 10 years, for the

STAFF REPORT NO. C13 (CONT'D)

continued use and maintenance of an existing pier and boat hoist, as described in Exhibit A and shown on Exhibit B (for reference purposes only) attached and by this reference made a part hereof; annual rent in the amount of \$274 with an annual Consumer Price Index adjustment; and liability insurance in an amount no less than \$1,000,000 per occurrence.

LAND DESCRIPTION

One parcel of submerged land situate in the bed of Lake Tahoe, lying adjacent to Lot 2 of fractional Section 21, Township 16 North, Range 17 East, MDM., as shown on Official Government Township Plat approved November 10, 1865 County of Placer, State of California, and more particularly described as follows:

All those lands underlying an existing pier and boat hoist lying adjacent to those Lots as described in that Grant Deed recorded September 11, 2017 as Document Number 2017-0070084 in Official Records of said County.


TOGETHER WITH any applicable impact area(s).

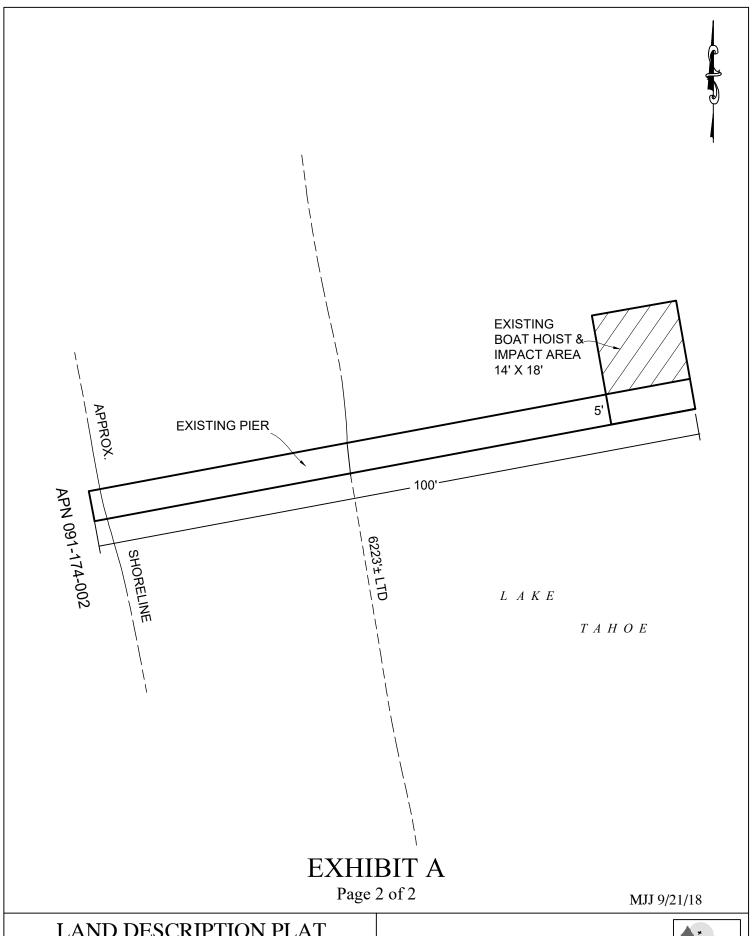
EXCEPTING THEREFROM any portion(s) lying landward of elevation 6223 feet LTD on the shoreline of said Lake Tahoe.

Accompanying plat is hereby made part of this description.

END OF DESCRIPTION

Prepared September 26, 2018 by the California State Lands Commission Boundary Unit.

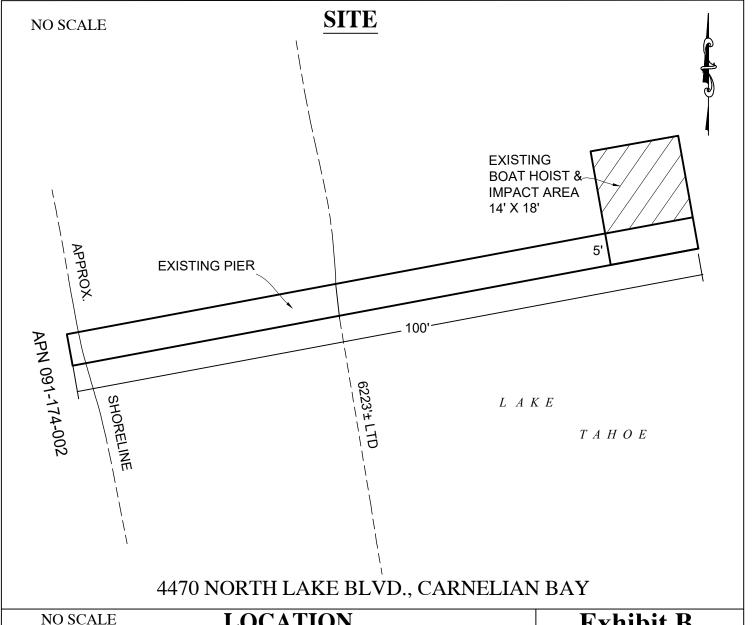




LAND DESCRIPTION PLAT PRC 4247.1, KENNEDY TRUST PLACER COUNTY

CALIFORNIA STATE LANDS COMMISSION





LOCATION

MAP SOURCE: USGS QUAD

This Exhibit is solely for purposes of generally defining the lease premises, is based on unverified information provided by the Lessee or other parties and is not intended to be, nor shall it be construed as, a waiver or limitation of any State interest in the subject or any other property.

Exhibit B

PRC 4247.1 **KENNEDY TRUST** APN 091-174-002 GENERAL LEASE -RECREATIONAL USE PLACER COUNTY

