STAFF REPORT C33

A 11 10/18/18 PRC 8778.1 S 3 J. Holt

GENERAL LEASE - RECREATIONAL AND PROTECTIVE STRUCTURE USE

APPLICANT:

Joseph M. Deak and Gretchen W. Deak

PROPOSED LEASE:

AREA, LAND TYPE, AND LOCATION:

Sovereign land located in Georgiana Slough, adjacent to 451 W. Willow Tree Lane, near Isleton, Sacramento County.

AUTHORIZED USE:

Use and maintenance of an existing boat dock, boat lift, gangway, three pilings, and bank protection.

LEASE TERM:

10 years, beginning May 5, 2018.

CONSIDERATION:

Boat Dock, Boat Lift, Gangway, and Three Pilings: \$125 per year, with an annual Consumer Price Index adjustment.

Bank Protection: The public use and benefit; with the State reserving the right at any time to set a monetary rent if the Commission finds such action to be in the State's best interests.

SPECIFIC LEASE PROVISIONS:

- 1. Liability insurance in an amount no less than \$1,000,000 per occurrence.
- Lessee agrees and acknowledges hazards associated with sea-level rise may require additional maintenance or protection strategies regarding the improvements on the Lease Premises.

STAFF ANALYSIS AND RECOMMENDATION:

Authority:

Public Resources Code sections 6005, 6216, 6301, 6321, 6321.2, 6501.1, 6503, and 6503.5; California Code of Regulations, title 2, sections 2000 and 2003.

Public Trust and State's Best Interests Analysis:

On May 5, 2008, the Commission authorized a 10-year General Lease – Recreational and Protective Structure Use to Joseph M. Deak and Gretchen W. Deak (Item C16, May 5, 2008). That lease expired on May 4, 2018. The Applicant is now applying for a General Lease – Recreational and Protective Structure Use, for the continued use and maintenance of an existing floating boat dock, boat lift, gangway, three pilings, and bank protection.

The proposed lease area contains the same facilities as in the prior lease. These facilities are used for recreational boating and shoreline protection purposes. They have existed at this location for many years. Recreational boating and water recreation are water-dependent activities, generally consistent with the common law Public Trust Doctrine. The California Legislature has identified private recreational boating facilities as an authorized use of Public Trust lands (Pub. Resources Code, § 6503.5). The existing bank protection will maintain and improve the integrity of the river channel, which will help protect the Public Trust resources in Georgiana Slough for recreational and navigational use by the public at no cost to the public.

The proposed lease does not alienate the State's fee simple interest or permanently impair public rights. The lease is limited to a 10-year term; does not grant the lessee exclusive rights to the lease premises; and reserves an easement to the public for Public Trust-consistent uses. Upon termination of the lease, the lessee may be required to remove all improvements from State land.

The proposed lease requires the lessee to insure the lease premises and indemnify the State for any liability incurred as a result of the lessee's activities thereon. The lease also requires the payment of annual rent to compensate the people of the State for the occupation of the public land involved.

Climate Change:

Climate change impacts including sea-level rise, increased wave activity, storm events, and flooding are not limited to the open coast. The lease area is located within a tidally influenced region vulnerable to flooding at current sea levels. In the foreseeable future, this area will be at a higher risk of flood exposure given future projected scenarios of sea-level rise. The facilities associated with this lease area include: an existing floating boat dock, boat lift, gangway, three pilings, and bank protection.

By 2030, this region could see up to 1 foot of sea-level rise (from year 2000 levels), 2 feet by 2050, and possibly more than 5 feet by 2100 (National Research Council 2012). This effect could increase Georgiana Slough's inundation levels within the lease area. In addition, as stated in *Safeguarding California Plan: 2018 Update* (California Natural Resources Agency 2018), climate change is projected to increase the frequency and severity of natural disasters related to flooding, fire, drought, extreme heat, and storms (especially when coupled with sea-level rise).

Climate change could have a number of impacts for this region. The amount and timing of snowmelt runoff will likely change such that runoff pulses are earlier in the season and stronger precipitation events will occur over a shorter period of time. This outcome is because warming temperatures will result in more water falling as rain rather than snow, earlier spring snowmelt, and less snowpack overall. In rivers and tidally influenced waterways, more frequent and powerful storms can result in increased flooding conditions and damage from storm-created debris. In addition, there will be greater amounts of runoff because less water will be trapped at higher altitudes in snowpack. Conversely, climate-change induced droughts could decrease river levels and flow for extended periods of time. Climate change and sea-level rise will further influence coastal and riverine areas by changing erosion and sedimentation rates. In rivers and tidally influenced waterways, flooding and storm flow will likely increase scour, decreasing bank stability and structure.

The combination of these projected conditions could increase the likelihood of damage to structures within the lease premises during the term of the lease. For example, the potential for more frequent and stronger storm events may expose the lease area structures to higher flood risks and cause facilities to be damaged or dislodged, presenting hazards to public safety as well as dangers for navigation within the channel. Conversely, prolonged drought conditions could lower water levels, exposing previously submerged structures to the elements and potentially leading to increased wear and tear on the pilings and dock. Lowered water levels could also reduce navigability of the channel, thereby increasing hazards and impacting the function and utility of the lease area structures.

The floating dock and gangway are adaptable to variable water levels, allowing them to rise and fall with storms and droughts, and increasing their resiliency to some climate change impacts. These structures may require more frequent maintenance to ensure continued functionality, during and after storm seasons and to avoid dislodgement of dock

facilities. The fixed features, such as pilings and bank protection may need reinforcement to withstand higher levels of flood exposure. Regular maintenance, as required by the terms of the lease, will reduce the likelihood of severe structural degradation or dislodgement.

Pursuant to the proposed lease, the applicant acknowledges that the lease premises and adjacent upland (not within the lease area) are located in an area that may be subject to effects of climate change, including sea-level rise.

Conclusion:

For all the reasons above, staff believes the issuance of this lease will not substantially interfere with Public Trust needs, is consistent with the Public Trust, and is in the best interests of the State.

OTHER PERTINENT INFORMATION:

- 1. This action is consistent with Strategy 1.1 of the Commission's Strategic Plan to deliver the highest level of public health and safety in the protection, preservation, and responsible economic use of the lands and resources under the Commission's jurisdiction.
- 2. Staff recommends that the Commission find that this activity is exempt from the requirements of the California Environmental Quality Act (CEQA) as a categorically exempt project. The project is exempt under Class 1, Existing Facilities; California Code of Regulations, title 2, section 2905, subdivision (a)(2).

Authority: Public Resources Code section 21084 and California Code of Regulations, title 14, section 15300 and California Code of Regulations, title 2, section 2905.

EXHIBITS:

- A. Land Description
- B. Site and Location Map

RECOMMENDED ACTION:

It is recommended that the Commission:

CEQA FINDING:

Find that this activity is exempt from the requirements of CEQA pursuant to California Code of Regulations, title 14, section 15061 as a categorically exempt project, Class 1, Existing Facilities; California Code of Regulations, title 2, section 2905, subdivision (a)(2).

PUBLIC TRUST AND STATE'S BEST INTERESTS:

Find that the proposed lease will not substantially interfere with the Public Trust needs and values at this location, at this time, and for the foreseeable term of the lease; is consistent with the common law Public Trust Doctrine; and is in the best interests of the State.

AUTHORIZATION:

Authorize issuance of a General Lease – Recreational and Protective Structure Use to Applicant beginning May 5, 2018, for a term of 10 years, for the continued use and maintenance of an existing boat dock, boat lift, gangway, three pilings, and bank protection, as described in Exhibit A and shown on Exhibit B (for reference purposes only) attached and by this reference made a part hereof; consideration for the floating boat dock, boat lift, gangway, and three pilings: \$125 per year, with an annual Consumer Price Index adjustment; consideration for the bank protection: the public use and benefit, with the State reserving the right at any time to set a monetary rent if the Commission finds such action to be in the State's best interests; and liability insurance in an amount no less than \$1,000,000 per occurrence.

EXHIBIT A

PRC 8778.1

LAND DESCRIPTION

A parcel of tide and submerged land situate in the bed of the Georgiana Slough lying adjacent to Swamp and Overflow Survey 943, patented April 14, 1873, Sacramento County, State of California, more particularly described as follows:

All those lands underlying an existing floating boat dock, lift, gangway, 3 pilings lying adjacent to that parcel as described in that Grant Deed recorded December 19, 2003 in Book 20031219, Page 83 in Official Records of said County.

TOGETHER WITH any applicable impact area(s).

ALSO TOGETHER WITH that land lying immediately beneath any bank protection structure lying adjacent to said parcel.

EXCEPTING THEREFROM any portion(s) lying landward of the Ordinary High Water Mark of the right bank of the Georgiana Slough.

Accompanying plat is hereby made part of this description.

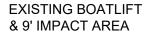
END OF DESCRIPTION

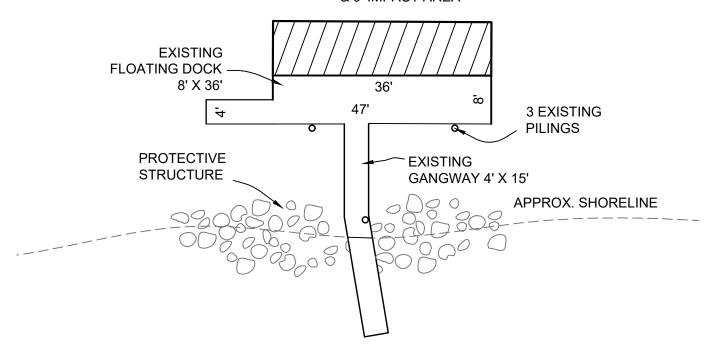
Prepared September 18, 2018 by the California State Lands Commission Boundary Unit.





Georgiana Slough





APN 156-0100-023

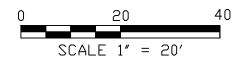


EXHIBIT A

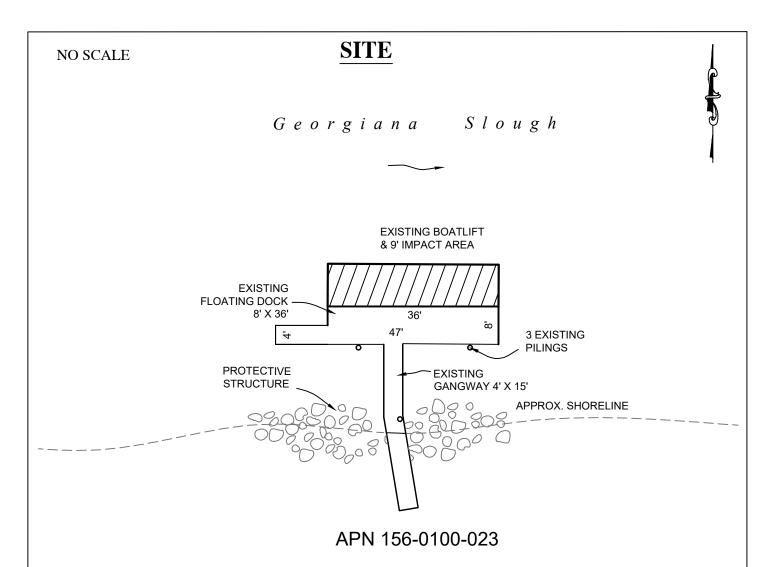
Page 2 of 2

MJJ 9/03/18

LAND DESCRIPTION PLAT PRC 8778.1, DEAK SACRAMENTO COUNTY

CALIFORNIA STATE LANDS COMMISSION





451 W. WILLOW TREE LANE, ISLETON

